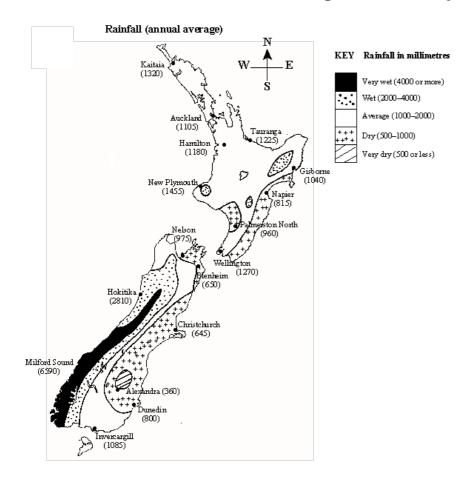
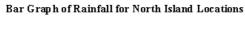
New Zealand rainfall

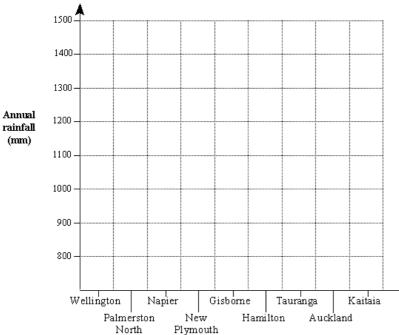
This task is about reading a climate map and creating a graph.



| a) | Which of the named places receives the most rainfall in the |
|----|---|
| | i) North Island? |
| | ii) South Island? |
| b) | Write a statement which compares rainfall on the West Coast of the South Island, with rainfall on the East Coast of the South Island. |
| | |
| | |
| c) | From the key, what description is given for the annual average rainfall in millimetres for the area in which you live? |
| | (A) Very wet |
| | (B) Wet (C) Average |
| | (D) Dry |
| | (E) Very dry |

d) Complete this bar graph for the annual rainfall of the North Island places marked on the map.





Published on Assessment Resource Banks (https://arbs.nzcer.org.nz)